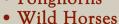


Ponghorns









N&W to the Red Desert

"WHAT MAKES RAWLINS UNIQUE"

Continental Divide



Geology

Dramatic high desert landscape.

• Rawlins Uplift, north of town.



Crossroads Story

Region of many trails, animal & human, ancient & modern.





LINCOLN **HIGHWAY**

- Overland Trail SE
- Stagecoach Rawlins-Ft. Washakie N Rawlins-White River Agency SW
- Railroad
- Lincoln Highway



American Indian Story

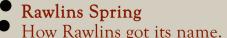
- Prehistoric Trails: Animal and First Peoples N & S Followed by Overland Trail & Stagecoach
- Stone Circles: Tipi Rings
- Fasting Site: Vision Quest
- Bison: SE Region, Herds, Migration, Kill Sites
- Rock Art: SW Region



Sheep Ranching

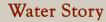
- Sheep Wagon: invented in Rawlins
- Vivion Ranch: The Flying L Brand





Rawlins Red Paint Mine

• Used to paint the Brooklyn Bridge 1847



World class drinking water sources.

- Sage Creek Watershed: 14 springs
- Nugget Formation: 3 Miller Wells
- Pipeline: Follows the path of the old Wood Pipeline to
- Water Treatment Plant
- North Platte River

Wind & Snow

• Blizzard of '49: Six storm fronts lasting 45 days.

Outlaw History

- State Penitentiary
- Big Nose George & **Outlaw Stories**

















